

District Rezoning

17 AUGUST 2021

Contacts



The following people served on the rezoning committee:

Cathy Mittelstadt Martha von Mering

Bobby Bossardet Dave Freeman

Paul Peacock Patty Bott

Ryan Deising Jason Wheeler

Marquez Jackson Tammy Yorke

Don Rowls Chris Stefancik

Actions taken by the board



The Flagler School Board approved moving 6th grade to the middle schools on 4/20/21 effective the 2022/2023 School year

This decision was based upon the following information:

- Flagler's student population is growing
- The current K-6 and High schools are over capacity, and there is available capacity at the Middle School level

Where we are, K-5 (as of 8-16-2021)



Current (Enrollment)

5-Year Projected(Residing)

School	Student Count	% Capacity
BTES (K-5)	1,144	73%
BES (K-5)	953	60%
OKES (K-5)	974	76%
RES (K-5)	858	58%
WES (K-5)	795	76%
BTMS (6-8)	1,597	108%
ITMS (6-8)	1,309	81%
FPC (9-12)	2,717	107%
MHS (9-12)	1,761	79%

School	Student Count	% Capacity
BTES (K-5)	1,336	89%
BES (K-5)	1,606	102%
OKES (K-5)	1,497	116%
RES (K-5)	1,073	72%
WES (K-5)	767	73%
BTMS (6-8)	2,269	153%
ITMS (6-8)	1,428	89%
FPC (9-12)	3,977	157%
MHS (9-12)	2,123	105%

The Need to Rezone



Current school boundaries are insufficient for our growth

With the proposed plan, Flagler Schools can:

- Minimize student travel time.
- Align school demographics to the county.
- Maximize school facility usage.
- Increase resource allocation efficiency.
- Increase fiscal responsibility.

Map Design



Utilized Demographic Software and Geocoding of students residences

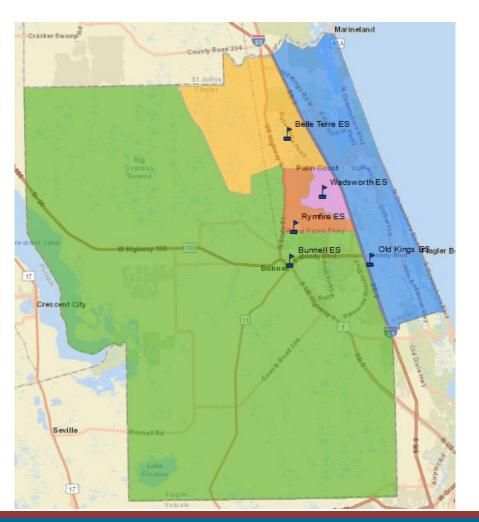
CONSIDERED:

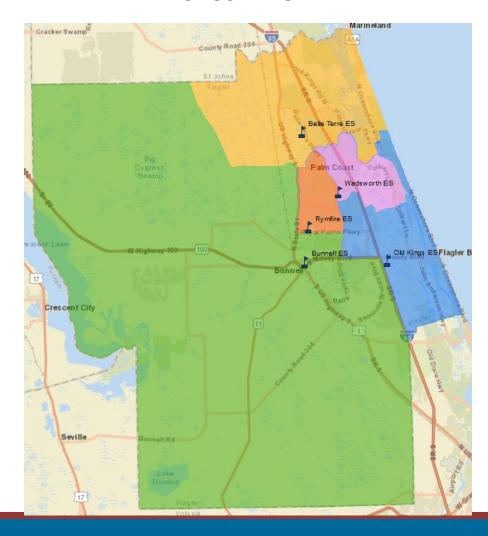
- Main arteries
- Water ways
- Bus routing & student ride time
- Neighborhood outlines
- Student/County demographics

Maps – Proposed Elementary



CURRENT ZONE

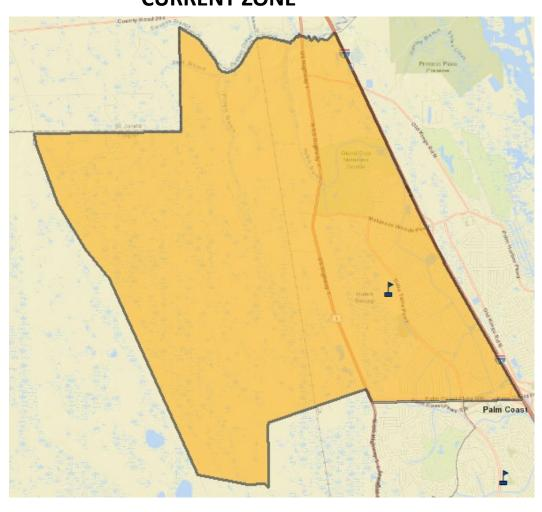


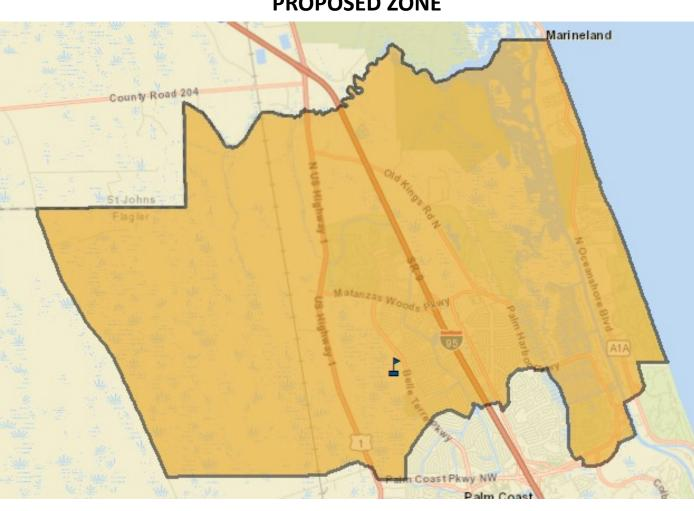


Maps – Belle Terre Elementary



CURRENT ZONE PROPOSED ZONE

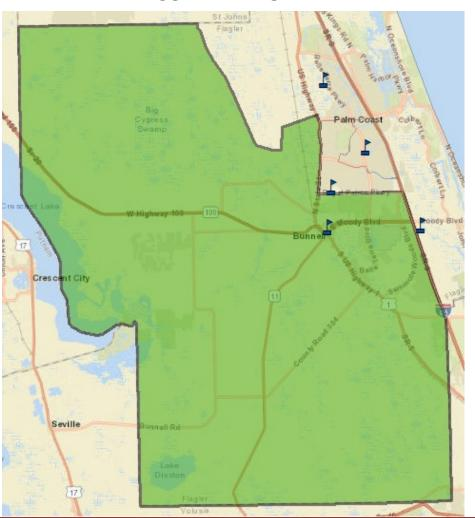


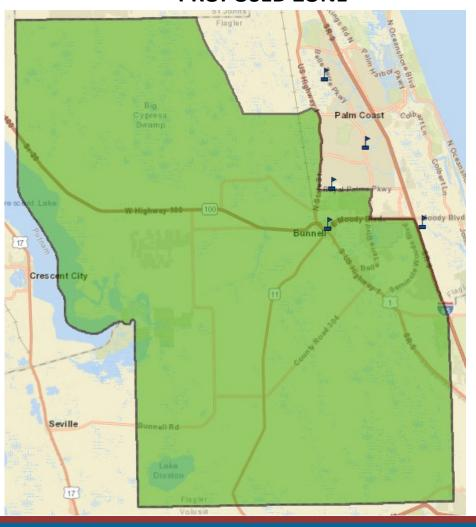


Maps – Bunnell Elementary



CURRENT ZONE





Maps – Old Kings Elementary



CURRENT ZONE

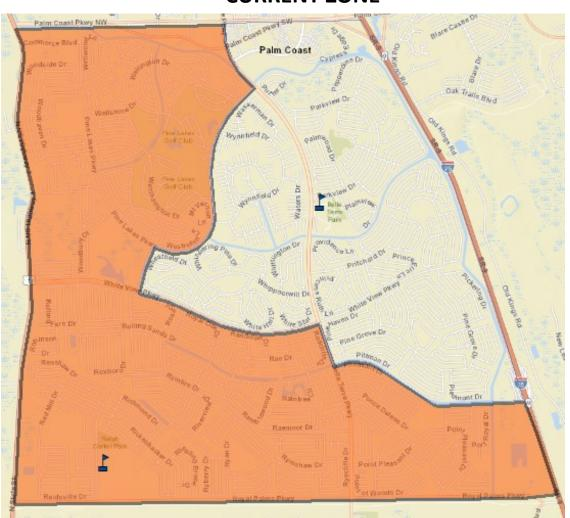


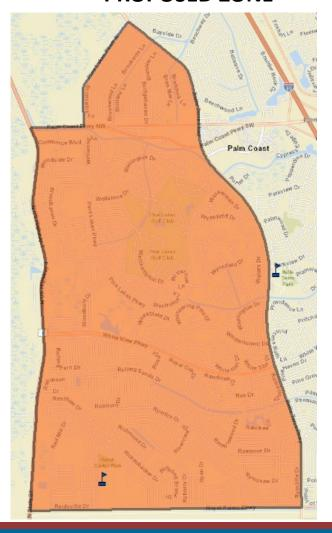


Maps – Rymfire Elementary



CURRENT ZONE

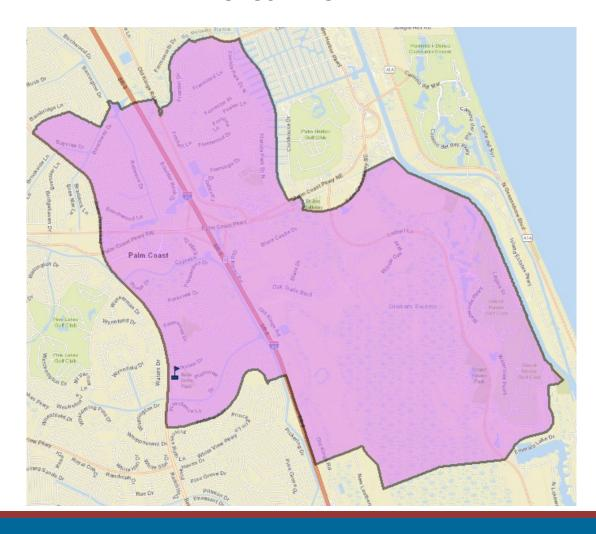




Maps – Lewis E. Wadsworth Elementary



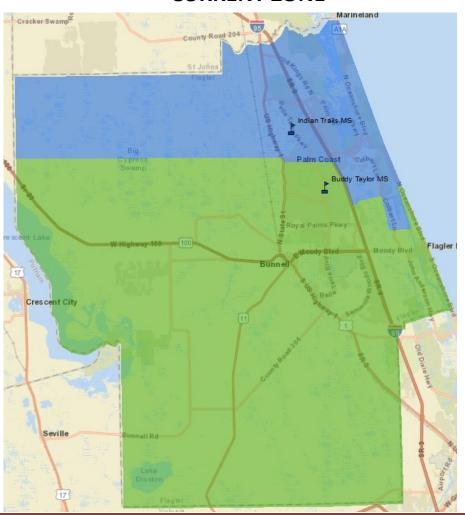
CURRENT ZONE

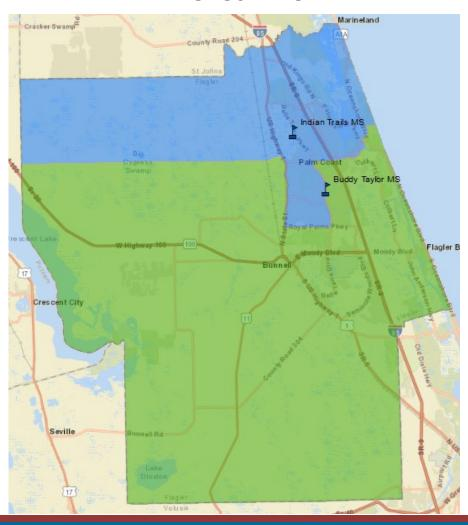


Maps – Middle School



CURRENT ZONE

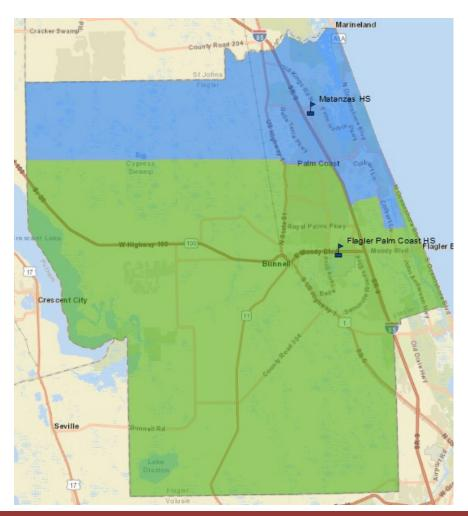


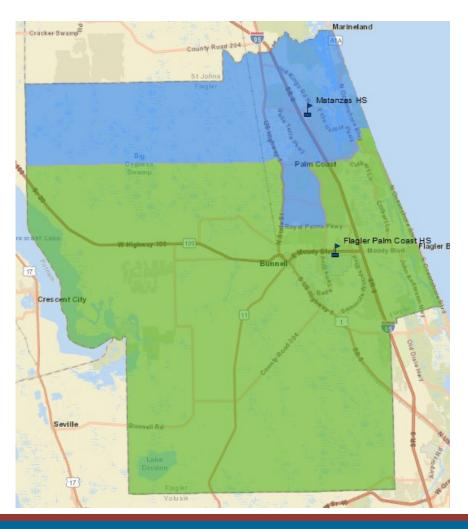


Maps – High School



CURRENT ZONE





School Choice and Other Policies



School choice is currently available if a school is below 90% capacity.

Recommendations:

- Set internal standard operating procedures
- Establish grandfather guidelines for current students

Timeline



August 17, 2021 – School Board information workshop (1:00 p.m.)

August 25, 2021 – Rezoning Listening forum

August 26, 2021 – Rezoning Listening forum

Information workshops:

- September 21, 2021
- October 19, 2021
- November 16, 2021

December 21, 2021 – Submit final plan to School Board for adoption

August 2022-23 – New school boundaries in effect

Communication of the Proposal



Public Rezoning Listening Forums

- Buddy Taylor Middle School on August 25 at 6:30 p.m.
- Indian Trails Middle School on August 26 at 6:30 p.m.

Websites and Social Media

- Website for address checking based upon zoning proposal
- Information on individual school websites
- Let's Talk app integration
- Automated calls to families

Any Questions?

